

An **AVJennings** community.

in



RIPLEY

Live life at **your tempo.**

Situated in Brisbane's fast-growing south west corridor, this vibrant new master-planned community offers all the advantages and convenience of a connected modern lifestyle.

Bringing a unique tempo into this corridor, we endeavour to create a beautiful and inclusive life for residents from different walks of life.

Tucked into the Ripley Valley, Cadence is just 45km west of Brisbane, 10km south of Ipswich and 3km from Ripley Town Centre. It's a great location and our carefully-planned community has fewer than 330 homes, so you'll never feel crowded out.

There's a great range of land lots and a variety of homes suitable for all budgets and life stages. At Cadence, it's easy to find the perfect place and space that works for you, both now and into the future.



Manual Providence of the local division of t

AVJennings[®]

 Brisbane CBD 45 Kilometres

9 9 9 10-

12111111

A - 61- 2

RIPLEY

an at head

- Instation of

RAAF Amberley Base — 13 Kilometres

Go with the flow.

At Cadence it's easy to get where you need to go. The community is well serviced by major roads to speed you to work, to Ipswich, Springfield, Brisbane and to all points between. Supermarkets, shopping, entertainment, childcare, schools and services are all within easy reach from here. Ripley Valley Primary School & Secondary College 5 Kilometres

man and a

Ripley Town Centre 2.8 Kilometres

Springfield Lakes 18 Kilometres



-0

-0

A place of peace and seclusion.







Cadence, close to it all.

● EDUCATION & CHILDCARE

- 1. Deebing Heights State School
- 2. Bremer State High School
- 3. Ipswich Grammar School
- 4. Ipswich Girls' Grammar School
- 5. Amberley District State School
- 6. Goodstart Early Learning Yamanto
- 7. Starkids Early Learning Centre
- 8. USQ Springfield Campus
- 9. Claremont State Special School
- Churchill State School
 Bethany Lutheran
- Primary School
- 12. Ipswich Central State School
- **13.** Ipswich State High School

CONNECTIVITY

- 14. Centenary Highway
- 15. Ipswich Motorway
- 16. Springfield Central Station
- 17. Cunningham Highway
- 18. Centenary Highway
- 19. Springfield Station

LEISURE CENTRES

- **20.** Splash 'n' Play Adventure Park
- 21. Orion Lagoon
- 22. Ipswich Indoor Sports Centre
- 23. Ipswich Netball Association
- 24. Sandy Gallop Golf Club & Function Centre Ipswich
- 25. Brookwater Golf & Country Club
- 26. Willowbank Raceway
- 27. Yamanto Anytime Fitness
- **28.** Snap Fitness 24/7 Yamanto
- 29. Ripley Markets
- 30. Ripley Anytime Fitness
- **31.** Ipswich Golf Day & Night Driving Range

MEDICAL

- 32. Ipswich Hospital
- **33.** Mater Private Hospital Springfield
- **34.** Yamanto Family Practice
- 35. Priority Health Medical Centre
- **36.** St Andrews Private Hospital
- 37. Ripley Dental
- 38. Ripley Medical & Skin Clinic

SHOPPING & DINING

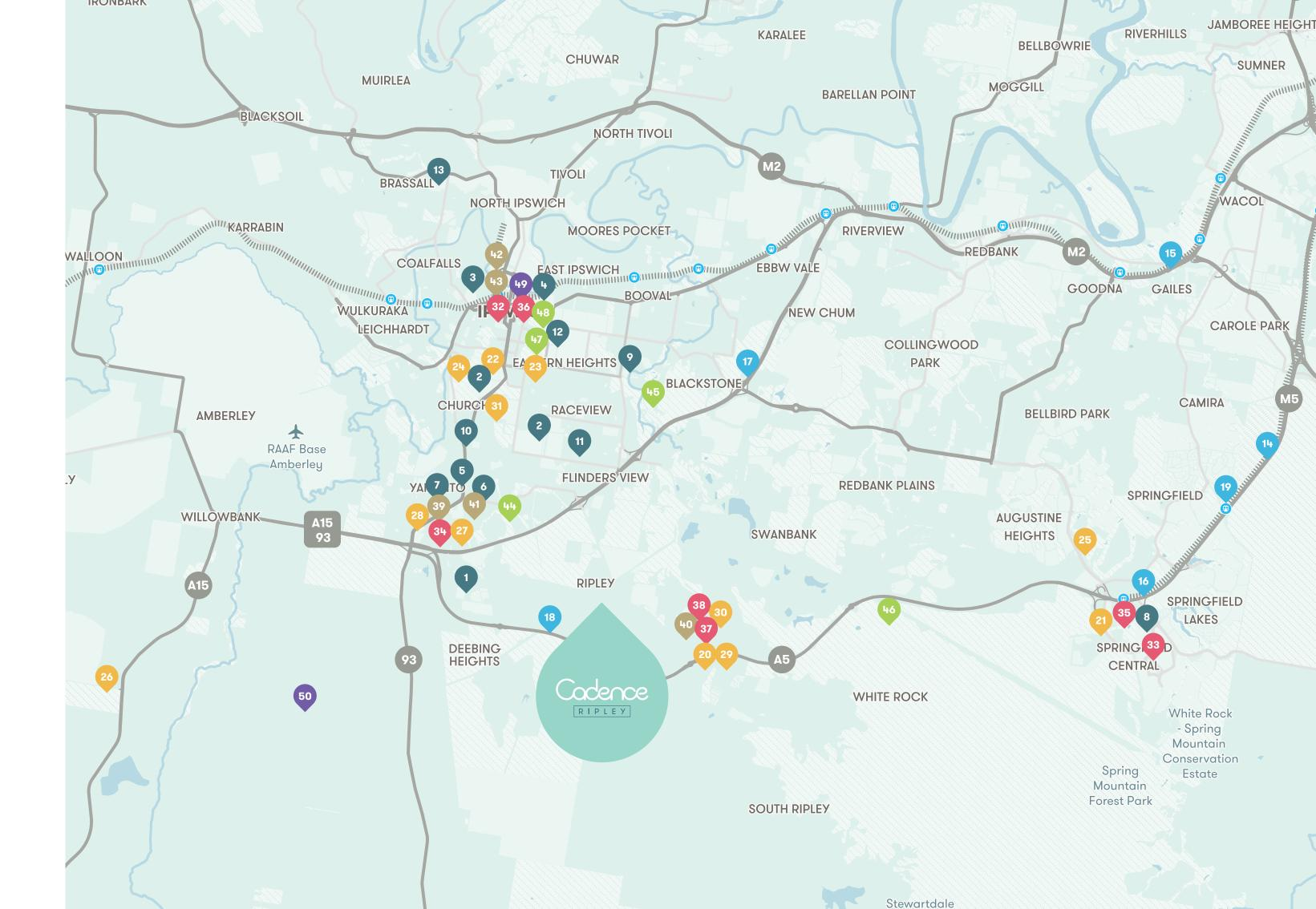
- **39.** Yamanto Shopping Centre
- 40. Ripley Town Centre
- **41.** Orion Springfield Central
- **42.** Riverlink Shopping Centre
- **43.** Ipswich City Mall

PARKS & FORESTS

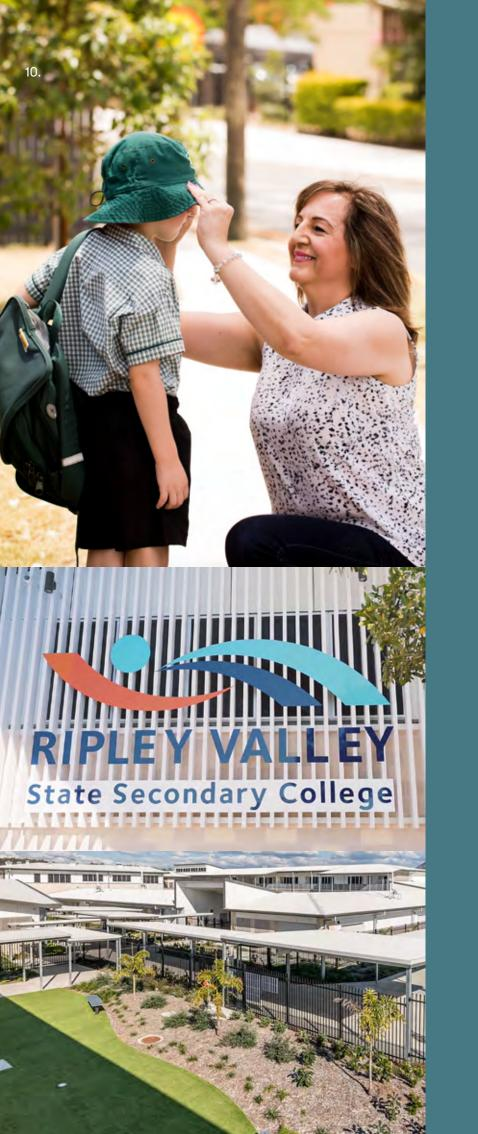
- 44. Deebing Creek Nature Reserve
- **45.** Worley Park
- 46. White Rock Conservation Area
- 47. Limestone Park
- 48. Queens Park

VINEYARDS

- 49. Belvidere Winery
- 50. Ironbark Ridge Vineyard



AVJennings[•]



Schools, healthcare & shopping.

Public schools

Primary Schools

Your local primary school is Ripley Valley State School located just 5 minutes drive from Cadence with approximately 300 students from Prep to Year 6. The school caters to a diverse community made up of young and older families from varying backgrounds and cultures.

12 minute drive

Churchill State School 13 minute drive

Ripley Valley State Secondary College opened in January 2020 with approximately 130 Year 7 and 8 students. The school will grow each year with an additional grade until 2024 with the first cohort of year 12 graduates.

24 minute drive

$\stackrel{\text{\tiny $\widehat{\ensuremath{\mathbb{R}}}}}{=}$ Private schools

18 minute drive

15 minute drive

22 minute drive

Secondary School 17 minute drive

Springfield Anglican College Primary School 18 minute drive St Peters Springfield 18 minute drive

Bethany Lutheran Primary SchoolGood Shepherd Catholic10 minute drivePrimary School20 minute drive



🗄 Health

Ipswich Public Hospital 17 minute drive. This is a major acute hospital with 341 beds and offers services in all major health specialties.

17 minute drive

12 minute drive

H Shopping

Ripley Town Centre Just 4 minutes by car, the estimated \$1.5 billion masterplanned Ripley Town Centre, will grow to become a major, 25 hectare centre, with retail, dining, healthcare and education, commercial, specialty services, entertainment, parklands, and a proposed state-of-the-art transit centre.

Yamanto Shopping Centre Located only 11 minutes drive from Cadence, Yamanto Shopping Centre is anchored by high performing Woolworths supermarket, Super Amart, . McDonalds, Caltex and a further 25 specialty stores.

Orion Springfield Central Shopping Centre 16 minute drive. Orion Springfield Central Shopping Centre has free all day parking for over 3,000 cars, with over 190 specialty stores, many large retailers and

Springfield 17 minute drive. This hospital is just three years old. It has 80 beds, medical and surgical services, including an oncology unit.

Ipswich City Square

An 18 minute drive from Cadence, Ipswich City Square is being upgraded to meet the needs of a fast growing city, with a range of retail outlets, riverside bar, new library and 25 acres of public space.

Riverlink Shopping Centre

Less than 19 minutes away, the Riverlink Shopping Centre is the largest shopping centre in the Ipswich Region, with over 100 specialty stores and many major retailers.

Ripley Markets

The Ripley Markets are open the second Saturday of every month with over 60 stalls featuring live music, delicious food stalls from all around the world, handmade homewares, fantastic fashion and farm animals, jumping castle and even a circus school to boot.

AVJennings


The rhythms of life don't cost **the earth.**

As you can see here, at Cadence our street names are inspired by music related words - such as Tempo Drive and Melody Street.

At Cadence we want to offer a daily reminder of the happy rhythms of life and we want to extend this happiness to as many people as we can, which is why Cadence offers affordable entry points to our community.

As this plan shows, there are a variety of land lots to choose from so whether you're looking to build your first home, moving up, or gearing down, you can find your perfect space at Cadence.





AVJennings[•]

RIPLEY TOWN CENTRE 4 MINS DRIVE

Ν

Your community developer.

AVJennings[•]

Everyone wants to belong somewhere. It's an important part of the human spirit. At AVJennings we help people build brighter futures by creating communities they want to belong to and grow with.

We know everyone has different needs and wishes for the place they live. That's why we offer a range of ways to get the home you want. You can buy a block of land, a finished home, townhome, terrace or apartment. We can work with your builder, or help you choose one.

We also know a home is part of a community, which is why we make sure parkland, play spaces and pathways are incorporated into every development. It's why we locate our developments close to schools, shops and transport. It's why AVJennings is your community developer.





Call 131 878 or visit avjennings.com.au

Your community developer.

Disclamer: All images and descriptions contained in this plan are indicative only and have been prepared in good faith with due care. Alterations may occur without notice after the date of printing, September 2019. No liability for negligence or otherwise is assumed by AVJennings Properties Limited or its related entities. ® Registered Trademark. © AVJennings SPV No 20 Pty Ltd ACN 612 796 899. AVJennings SPV No 23 Pty Ltd ACN 616 398 237.